IVS WG 6

Final report

Rüdiger Haas

September 2013

Introduction

The IVS Directing Board established on its meeting in March 2009 in Bordeaux a working group on Education and Training. This working group is IVS WG6 and its work was to be reviewed regularly by the IVS DB at its meeting. The general aim of IVS WG6 is to support education and training in the field of geodetic and astrometric VLBI, in order to hand over and maintain expertise in this field for the next generations.

The Terms of Reference (ToR) of IVS WG6 were:

to establish contacts to education institutions in geodesy, geosciences and astrometry worldwide with the aim to raise interest in geodetic and astrometric VLBI among students

to develop education material that can be distributed to education institutions

to seek funding and to develop a concept and prepare the organization of training in form of for example IVS summer schools for master and PhD students

The WG was chaired by Rüdiger Haas: other initial members were Oleg Titov, Hayo Hase, Bjørn Engen, Johannes Böhm, Dirk Behrend, and Alan Whitney. Further candidate members were to be asked later to support the group.

ToR-1

The task was to establish contacts to education institutions in geodesy, geosciences and astrometry worldwide with the aim to raise interest in geodetic and astrometric VLBI among students. For this purpose several experts were asked to take care of the different continents:

Continent

North America South America Europe Asia Australia and Oceania Africa

Responsible team

Alan Whitney and Dirk Behrend Hayo Hase and Alan Whitney Rüdiger Haas and Johannes Böhm Dirk Behrend and Oleg Titov Oleg Titov and Bjørn Engen Lucia Plank and Rüdiger Haas

The responsible teams collected information on educational institutes that provide student education in geodesy, geosciences and astrometry. Unfortunately is the distribution of such institutions not equal for all continents. For some of the continents only a few contact addresses could be collected so far. There is more work to be done to collect potential contacts. Below we give a list of so far collected contacts addresses.

a) NORTH AMERICA:

Canada

- York University, Earth and Space Science Engineering, Spiros Pagiatakis, spiros (at) vorku.ca
- University of Calgary, Department of Geomatics Engineering, Prof. Michael G. Sideris, sideris (at) ucalgary.ca

México

- Universidad Autonoma de México, Departamento de Geodesia y Cartografía, Ing. Bartolo
 Lara Andrade, larandraba (at) gmail.com
- Instituto Politécnico Nacional, Unidad Ticomán Ciencias de la Tierra (ESIA), Ing. Julio Morales de la Garza, jmoralesd (at) ipn.mx

USA

- University of Colorado, Prof. Kristine Larson, kristinem.larson (at) gmail.com
- University of Nevada, Prof. Jeff Blewitt, gblewitt (at) unr.edu
- Lamont-Doherty Earth Observatory, Prof. James Davis, jdavis (at) Ideo.columbia.edu
- Ohio State University, Prof. Michael Bevis, mbevis (at) osu.edu

b) SOUTH AMERICA:

Argentina

- Universidad Nacional de La Plata - UNLP, Carrera de Ingeniería en Agrimensura, Dr. Ing. Marcos Actis, depagrim (at) ing.unlp.edu.ar

- Universidad Nacional de La Plata UNLP, Carrera de Geofísica, Decano Dr. Adrián Brunini, agrimen (at) fi.uba.ar
- Universidad Nacional de Buenos Aires UNBA, Carrera de Ingeniería en Agrimensura, Dr. Ing. Carlos Rosito, agrimen (at) fi.uba.ar
- Universidad Nacional de Tucumán UNT, Carrera de Ingeniería Geodésica y Geofísica,
 Decano Ing. Sergio José Pagani, Dr. José Luis Vacaflor, jvacaflor (at) herrera.unt.edu.ar
- Universidad Nacional de Cordoba UNC, Carrera de Ingeniería en Agrimensura, Decano Hector Gabriel Tavella, Ing. Susana Talquenca, comunicaciones (at) efn.uncor.edu
- Universidad Santiago del Estero, Carrera de Ingeniería en Agrimensura, Decano Héctor Rúben Paz, info-fce (at) unse.edu.ar
- Universidad Nacional del Sur UNS, Carrera de Ingeniería en Agrimensura, Decano Carlos Rossit, dtoinge (at) criba.edu.ar
- Universidad Nacional de Catamarca UNCA, Carrera de Ingeniería en Agrimensura, Rector Ing. Flavio Fama
- Universidad de Morón, Carrera de Ingeniería en Agrimensura, Rector Héctor Norberto Porto Lemma, ingenieria (at) unimoron.edu.ar
- Universidad Nacional Juan Maza, Carrera de Ingeniería en Agrimensura, Decano Vicente Gonzalo Cremades, gorelo (at) umaza.edu.ar
- Universidad Nacional del Litoral UNL, Carrera de Ingeniería en Agrimensura, Decano Ing. Mario Schreider, fich (at) fich.unl.edu.ar
- Universidad Nacional del Nordeste UNNE, Carrera de Ingeniería en Agrimensura, Decana
 Dra. Lidia Itatí Ferraro de Corona, estudios (at) exa.unne.edu.ar sae (at) exa.unne.edu.ar
- Universidad Nacional del Nordeste UNNE, Carrera de Ingeniería Civil, Decano Dr. Jorge Victor Pilar, info (at) ing.unne.edu.ar
- Universidad Nacional de Rosario UNR, Carrera de Ingeniería en Agrimensura, Decano Ing. Elect. Oscar Enrique Peire, secdec@fceia.unr.edu.ar many (at) fceia.unr.edu.ar

Brazil

- UNESP Universidade Estadual Paulista Júlio de Mesquita Filho, Departamento de Cartografia, Dr. João Carlos Chaves, icchaves (at) fct.unesp.br
- USP Universidade de São Paulo, Departamento de Engenharia de Transportes, Dr.
 Edvaldo Simões da Fonseca Junior, edvaldoj (at) usp.br
- UFRGS Universidade Federal do Rio Grande do Sul, Departamento de Geodésia, Dra.
 Andrea Lopes Iescheck, andrea.iescheck (at) ufrgs.br
- UFPE Universidade Federal de Pernambuco, Departamento de Engenharia Cartográfica,
 Dr. Carlos A. Pessoa M. Galdino, galdino (at) ufpe.br
- IME Instituto Militar de Engenharia, Seção de Ensino de Engenharia Cartográfica, Dr.
 Leonardo Castro de Oliveira, se6_chefia (at) ime.eb.br
- UERJ Universidade do Estado do Rio de Janeiro, Departamento de Engenharia Cartográfica, Dr. Amauri Ribeiro Destri, destri (at) uol.com.br
- INPE Instituto Nacional de Pesquisas Espaciais, Serviço de Pós-Graduação, Jose Carlos Becceneri, becce@lac.inpe.br posgraduacao (at) pgrad.inpe.br
- ON Observatório Nacional, Geofísica, Dr. Sergio Luiz Fontes, sergio (at) on.br
- UFPR Universidade Federal do Paraná, Engenharia Cartográfica e de Agrimensura, Dr.
 Luís Augusto Koenig Veiga, kngveiga (at) ufpr.br

Chile

- ACAPOMIL Academia Politécnica Militar, Jefatura de Estudios, Teniente Coronel Neira, geografia (at) acapomil.mil
- Universidad de Concepción, Ingeniería Geomática, Dr. Juan Carlos Báez Soto, jbaez (at)

udec.cl

- Universidad de Santiago de Chile, Ingeniería en Geomensura, Dr. Belfor Portal Valenzuela, belfor.portal (at) usach.cl
- Universidad Técnica Metropolitana, Escuela de Geomensura, Luis del Canto Harboe, geomensura (at) utem.cl
- Universidad de Antofagasta, Ingeniería en Geomensura, Luis Fernández San Martín, uovando (at) uantof.cl
- Universidad Bernardo O'Higgins, Ingeniería en Geomensura y Cartografía, Sr. Abel Fuentes, geomensura (at) ubo.cl
- Universidad de Talca, Geomática, Yony Ormazábal, yormazabal (at) utalca.cl
- INACAP Maipú, Ingeniería en Geomensura, Sr. René Martínez Muñoz, maipu (at) inacap.cl

Colombia

Universidad Distrital Francisco José de Caldas, Ingeniería Catastral y Geodesia,
 Coordinador - Ingeniería Catastral y Geodesia, ingcatastral (at) udistrital.edu.co

Costa Rica

- Universidad Nacional, Escuela de Topografia Catastro y Geodesia, Steven Oreamuno Herra, soreamun (at) una.ac.cr

Ecuador

- Escuela Politecnica del Ejercito, Carrera de Ingenieria Geográfica y Medio Ambiente, Dr Alfonso Tierra, fleon (at) espe.edu.ec
- Instituto Geográfico Militar, Proceso de Geodesia, Capitan Nicolay Vaca, nicolay.vaca (at) mail.igm.gob.ec

Honduras

Panamá

Universidad Tecnológica de Panamá, Escuela de Geotecnia Ingenería en Geomática, Chun
 Quan Huang Lin, chun.huang (at) utp.ac.pa

Venezuela

Universidad de Zulia, Departamento de Geodesia Superior, Escuela de Ingeniería
 Geodésica, Prof. Dr.-Ing. Eugen Wildermann, Prof. Msc-Ing. Karina Acurero, ewildermann
 (at) fing.luz.edu.ve kacurero (at) fing.luz.edu.ve

c) EUROPE:

Albania

– Tirana University, Department of Geography, Prof. Dr. Pal Nikolli, palnikolli (at) yahoo.com

Andorra

_ _

Austria

- TU Graz, Institute of Theoretical Geodesy and Satellite Geodesy, Prof. Dr. Torsten Mayer-Gürr: mayer-guerr (at) tugraz.at
- TU Wien, Institute of Geodesy and Geophysics, Prof. Dr. Johannes Böhm: johannes.boehm (at) tuwien.ac.at

Belarus

Belgium

- Royal Observatory of Belgium, Prof. Veronique Dehant, v.dehant (at) oma.be

Bosnia and Herzegovina

_ _

Bulgaria

– University of Architecture, Civil Engineering and Geodsy, Department of Geodesy, Prof. Georgi Mitrev, gmitrev_fgs (at) uacg.bg

Croatia

– University of Zagreb, Faculty of Geodesy, Institute of Geomatics, Prof. Zeljko Bacic, zbacic (at) geof.hr

Cyprus

_ -

Czech Republic

- Research Institute of Geodesy Topography and Cartography, Department of Geodesy and Geodynamics, Prof. Dr. Jakub Kostelecky, kakub.kostelecky (at) pecny.cz
- Czech Technical University in Prague, Department of Advanced Geodesy, Prof. Dr.Ing.
 Leoš Mervart, k152 (at) fsv.cvut.cz
- Brno University of Technology, Institute of Geodesy, Prof. Otakar Svabensky, svabensky.o
 (at) fce.vutbr.cz
- VSB Technical University of Ostrava, Faculty of Mining and Geology, Institute of Geoinformatics, Prof. Dr. Zdenek Divis, zdenek.divis (at) vsb.cz
- Charles University in Prague, Faculty of Mathematics and Physics, Department of Geophysics, Prof. Zdenek Martinec, zdenek (at) hervam.troja.mff.cuni.cz

Denmark

- Aalborg University (AAU), Kai Borre, borre (at) es.aau.dk
- Technical University of Denmark (DTU), Niels Andersen, na (at) space.dtu.dk
- Technical University of Denmark (DTU), Per Knudsen, pk (at) space.dtu.dk

Estonia

- University of Tartu,
- University of Tallinn, Artu Ellman, Harli Jurgensen

Finland

- Aalto University, Martin Vermeer, martin.vermeer (at) aalto.fi
- Finnish Geodetic Institute (FGI), Markku Poutanen, martin.poutanen (at) fgi.fi

France

Georgia
Germany - Bonn University, PD Axel Nothnagel, nothnagel (at) uni-bonn.de - TU München, Prof. Hugentobler, urs.hugentobler (at) bv.tum.de - Karlsruhe Institute of Technology, Prof. Heck, bernhard.heck (at) kit.edu - Stuttgart University, Prof. Nico Sneuw - Leibniz University Hannover, Prof. Jürgen Müller, mueller (at) ife.uni-hannover.de
Greece
Hungary
Iceland
Ireland
Italy
Kazakhstan –
Latvia – Univertity of Latvia, Prof. Janis Kaminski, janis.kaminski (at) gmail.com
Liechtenstein
Lithuania – –
Luxembourg - University of Luxembourg, Prof. Olivier Francis, olivier.francis (at) uni.lu - University of Luxembourg, Prof. Felix Norman Teferle, norman.teferle (at) uni.lu - University of Luxembourg, Prof. Tonie van Dam, tonie.vandam (at) uni.lu
Republic of Macedonia – State University of Tetova, Faculty of Natural Sciences and Mathematics, Prof. Dr. Bashkim Idrizi, bashkim.idrizi (at) unite.edu.mk
Malta
Moldova

Monaco

Montenegro
Netherlands – Delft University of Technology, Prof. Ambrosius, b.a.c.ambrosius (at) tudelft.nl
Norway – University Ås, Geomatics, Bjørn Rangvald Pettersson – University Ås, Oddgeir Kristiansen
Poland - Polish Academy of Sciences, Space Research Centre, Prof. Dr. Aleksander Brzezninski alek (at) cbk.waw.pl
Portugal
Romania
Russia – St.Petersburg University, St Petersburg, Prof. Veniamin Vityazev
San Marino
Serbia
Slovakia
Slovenia
Spain ——
Sweden - Royal Institute, Stockholm, Prof. Lars Sjöberg - Högskolan i Gävle, Stieg-Göran Mårtensson
Switzerland – ETH Zürich, Prof. Markus Rothacher, – University Bern, Rolf Dach
Turkey
Ukraine

United Kingdom

University of Nottingham, Prof. Terry MooreNewcastle University, Prof. Matt King, m.a.king (at) ncl.ac.uk
Vatican City
d) ASIA:
Afghanistan
Armenia
Azerbaijan
Bahrain —
Bangladesh
Bhutan
Brunei
Burma (Myanmar)
Cambodia
China - Wuhan University, Prof. Erhu Wei, ehwei (at) sgg.whu.edu.cn
Hong Kong
India —
Indonesia
Iran
Iraq

Israel
Japan – Sapporro University, Prof. Kosuke Heki,
Jordan
Kazakhstan
Korea, North
Korea, South
Kuwait
Kyrgyzstan
Laos
Lebanon
Malaysia
Maldives
Mongolia
Myanmar —
Nepal
Oman
Pakistan

Philippines
Qatar
Saudi Arabia
Singapore
Sri Lanka
Syria
Taiwan –
Tajikistan —
Thailand ——
Turkey
Turkmenistan
United Arab Emirates
Uzbekistan —
Vietnam – –
Yemen

e) Australia and Oceania

Australia	
 Fiji 	
Kiribati	
Marshall Islands	
Micronesia	
Nauru 	
New Zealand	
Palau	
Papua New Guinea	
Samoa	
Solomon Islands	
Tonga	
Tuvalu – –	
Vanuatu	

f) Africa
Algeria
Angola
Doulu
Benin
Botswana
Burkina Faso
Burundi
Cameroon
Cape Verde
Central African Republic
Chad
C
Comoros
Congo-Brazzaville
Congo-Kinshasa
Cote d'Ivoire
Djibouti
Egypt

Equatorial Guinea – –
Eritrea – –
Ethiopia – –
Gabon – –
Gambia – –
Ghana – –
Guinea – –
Guinea Bissau – –
Kenya – –
Lesotho
Liberia – –
Libya – –
Madagascar – –
Malawi – –
Mali – –
Mauritania – –

Mauritius

Morocco
Mozambique — —
Namibia —
Niger
Nigeria
Rwanda
Senegal ——
Seychelles
Sierra Leone
Somalia
South Africa – Hartebeesthoek Radio Astronomical Observtory, Prof. Ludwig Combrinck, ludwig (at) hartrao.ac.za
South Sudan
Sudan
Swaziland
São Tomé and Príncipe
Tanzania

Togo
m
Tunisia ——
Uganda
Western Sahara

Zambia

Zimbabwe

ToR-2

The task was to develop education material that can be distributed to education institutions.

The WG decided to start by collecting existing educational material. Material provided by Johannes Böhm and Harald Schuh from the Vienna Technical University, Austria, Chris Jacobs from the Jet Propoulsion Laboratory, USA, and Rüdiger Haas from Chalmers University of Technology, Sweden. The material consists of pdf-files and is available at http://www.evga.org/edumaterial.html

As a next step, the plan was to collect and compile the material presented at the IVS VLBI school. This material consists of 14 lectures and 3 exercises and is available at http://www.evga.org/material_vlbi_school_2013.html, see Figure 1 below.

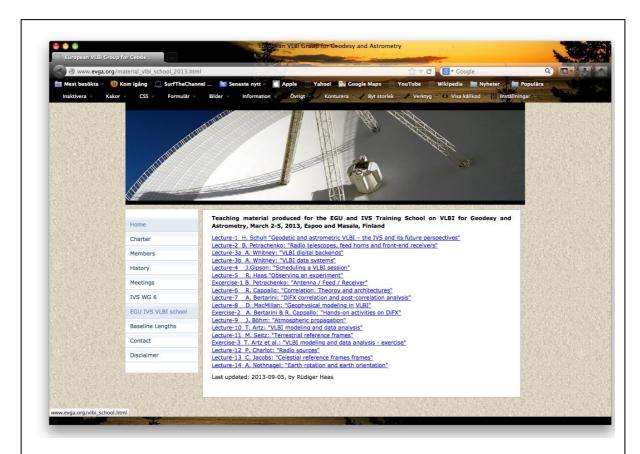


Figure 1 Webpage http://www.evga.org/material_vlbi_school_2013.html with the lecture material developed for the EGU and IVS Training school on VLBI for Geodesy and Astrometry, held in Espoo and Masala, Finland, March 2-5, 2013.

ToR-3

The task was to seek funding and to develop a concept and prepare the organization of training in form of for example IVS summer schools for master and PhD students.

Several attempts were done to apply for funding for a VLBI-school:

The first attempt was directed in the spring of 2011 towards NordForsk. NordForsk is an organisation under the Nordic Council of Ministers that provides funding for Nordic research cooperation as well as advice and input on Nordic research policy. We sent in an application to NordFork's call for "Research Training Courses 2011" and applied for about 230 kNOK funding of a VLBI-school that was planned for the summer of 2011. For this call, NordForsk received in total 52 applications, out of which 20 were funded. Unfortunately, our application did not get any support.

The second attempt was an application to the "Training of Radio Astronomers" program of RadioNet. RadioNet is a project supported by the European Commission under the 7th Framework Programme (FP7). A support by RadioNet on the order of up to 2 k€ was granted for the organisation of a VLBI-school.

The third attempt was an application to the European Geosciences Union (EGU) in the fall of 2011. We submitted a proposal for a VLBI-school to the "Topical Meetings and Training Schools for 2012" program of the EGU outreach committee. We applied for a total budget of 23.5 k€ to organise a VLBI-school in the late summer of 2012 at Onsala. In November 2011 the EGU informed us that they would support the VLBI-school by 5 k€.

Since we so far had only 7k€ support from RadioNet and EGU, we decided to organise the VLBI-school not as a stand-alone occasion, but in connection to another VLBI-related meeting. We anticipated that this would make it easier for teachers and students to participate. We chose the EVGA meeting in March 2013 in Finland and EGU agreed to move the VLBI-school to 2013. We also discussed further support for the VLBI-school with the Aalto University in Espoo, the Finnish Geodetic Institute in Masala, and the Onsala Space Observatory. These three institutions granted additional support in terms of access to lecture halls, bus transport, coffee breaks, lunches, and a school dinner. The logos of the sponsors of the VLBI-school are presented in Figure 2. IVS supported the VLBI-school though teachers that are members of IVS. A report on the VLBI-school is given on the following pages.




Figure 2 The logos of the sposors of the EGU and IVS Training School on VLBI for Geodesy and Astrometry, held in March 2013 in Finland.

Report on the

EGU and IVS Training School on VLBI for Geodesy and Astrometry

Held 2013, March 2-5, at Aalto University, Espoo (Finland) and the Finnish Geodetic Institute, Masala (Finland)

Rüdiger Haas, Markku Poutanen, Minttu Uunila, 2013-04-22

A) GENERAL INFORMATION

The "EGU and IVS Training School on VLBI for Geodesy and Astrometry" was held March 2-5, 2013, in Finland. It was organized by Rüdiger Haas, head of IVS Working Group 6 on VLBI Education, in collaboration with Markku Poutanen, head of the geodesy division at the Finnish Geodetic Institute (FGI), and Minttu Uunila from Aalto University, Metsähovi Radio Observatory, Finland. The main goal of the VLBI school was to educate and provide training for the next generation VLBI researchers that will work with the next generation VLBI system for Geodesy and Astrometry. For that purpose, four days of lectures and exercises were arranged, with the intention to cover the VLBI system for Geodesy and Astrometry as complete as possible.

The lectures covered technical aspects, scheduling and observations, details of the correlation process, modeling and data analysis, and interpretation of the results. There were in total 14 lectures and 3 hands-on exercises. Some impressions on the activities during the VLBI-school are shown in Figures 3-6. The final session of the VLBI-school was held together with the 14th IVS Analysis Workshop.

The teachers that were giving lectures at the VLBI school are international experts in their fields and come from several research institutions worldwide:

- · Thomas Artz (University of Bonn, Germany)
- · Alessandra Bertarini (Max Planck Institute for Radioastronomy, Germany)
- · Johannes Böhm (Vienna Technical University, Austria)
- · Roger Cappallo (MIT Haystack Observtory, USA)
- · Patrick Charlot (Bordeaux Observatory, France)
- · John Gipson (NASA, NVI Inc., USA)
- · Rüdiger Haas (Chalmers University of Technology, Sweden)
- · Chris Jacobs (JPL, NASA, USA)
- · Dan MacMillan (NASA, NVI Inc., USA)
- · Axel Nothnagel (University of Bonn, Germany)
- · Bill Petrachenko (National Resources Canada, Canada)
- · Harald Schuh (GeoForschungsZentrum Potsdam, Germany)
- · Manuela Seitz (DGFI, Germany)
- · Alan Whitney (MIT Haystack Observatory, USA)

There were more than 60 applications for participation in the VLBI school, from interested students worldwide, including all continents. Finally, more than 50 students really could attend the VLBI-school, see the list of participants in Section 3. More than 50 % of the participants are active in educational programs on master's or PhD level, while the rest were more senior researchers. More than 35 % of the participants were female. The lecture slides are available via the webpages of the European VLBI Group for Geodesy and Astrometry (EVGA, www.evga.org/material_vlbi_school_2013.html).

The VLBI-school received some financial support from the European Geosciences Union (EGU) that was entirely used to support parts of the travel expenses of the master's and PhD students. The Onsala Space Observatory provided support for food in terms of coffee breaks and lunches during the VLBI-school. Aalto University provided the lecture room on Saturday, Monday and Tuesday, while the Finnish Geodetic Institute provided the lecture room on Sunday and some food. A small number of master's and PhD students sent in claims to RadioNet3 and were refunded for additional travel expenses.



Figure 3: Students listening to a lecture during the VLBI-school in the lecture hall at Aalto University, Espoo.



Figure 4: Alessandra Bertarini giving a lecture for the VLBI-school at the Finnish Geodetic Institute, Masala.



Figure 5: Roger Cappallo (right) advising a student group during Exercise-2 on software correlation.



Figure 6: Axel Nothnagel (left) supervising a student group during Exercise-3 on data analysis.

B) THE PROGRAM OF THE TRAINING SCHOOL

Day-1 (Saturday, 2013-03-02, @ Aalto University, Espoo) 09:00-09:15 Welcome and practical information (R. Haas, M. Poutanen) 09:15-10:00 "General overview on geodetic and astrometric VLBI and the IVS" (H. Schuh) 10:00-10:30 --- coffee break ---10:30-12:00 "Radio telescopes, feed horns and receivers" (B. Petrachenko) --- lunch break ---12:00-13:00 13:00-14:30 "Digital backends and data acquisition" (A. Whitney) --- coffee break ---14:30-15:00 15:00-16:30 "Experiment scheduling" (J. Gipson) 16:30-17:15 "Observing an experiment" (R. Haas) 17:15-18:00 Exercise-1 (theoretical calculations, B. Petrachenko) Day-2 (Sunday, 2013-03-03, @ FGI, Masala) 08:30-09:00 bus leaves from Helsinki downtown to Radissson blu Otaniemi Espoo 09:00-09:30 bus leaves from Radiosson blu Otaniemi Espoo to FGI Masala 09:30-11:00 "Correlator Architectures and VLB2010" (R. Cappallo) --- coffee break ---11:00-11:30 11:30-13:00 "Correlation preparation and post-correlation analysis" (A. Bertarini) --- lunch break ---13:00-14:00 14:00-15:30 "Geophysical models" (D. MacMillan) --- coffee break ---15:30-16:00 16:00-17:30 Exercise-2 (software correlation) (A. Bertarini & R. Cappallo) 17:30-20:00 "VLBI-school dinner" 20:00-21:00 bus transport back to Radiosson blu Otaniemi Espoo & Helsinki downtown Day-3 (Monday, 2013-03-04, @ Aalto University, Espoo) 09:00-10:30 "Atmospheric propagation" (J. Böhm) --- coffee break ---10:30-11:00 11:00-12:30 "Data modeling and analysis" (Th. Artz) 12:30-13:30 --- lunch break ---13:30-15:00 "Terrestrial reference frame" (R. Haas on behalf of M. Seitz) --- coffee break ---15.00-15.30 15:30-17:00 Exercise-3 (data analysis) (Th. Artz et al.) Day-4 (Tuesday, 2013-03-05, @ Aalto University, Espoo) 09:00-10:30 "Radio sources" (P. Charlot) 10:30-11:00 --- coffee break ---11:00-12:30 "Celestial Reference Frames" (Ch. Jacobs) --- lunch break ---12:30-13:30 13:30-15:00 "Earth rotation and orientation" (A. Nothnagel) 15:00-15:30 --- coffee break ---15:30-18:00 14th IVS Analysis Workshop (A. Nothnagel et al.)

C) DISCUSSION AND EVALUATION OF THE TRAINING SCHOOL

The event was a Training School on VLBI for Geodesy and Astrometry with in total 14 lectures and 3 exercises. All lectures were 90 minutes long, except one that was only 45 minutes long. The exercises were between 45 and 90 minute long, and very much appreciated by the students. The first exercise covered purely technical aspects and focused on aspects like the calculation of sensitivity of radio astronomical systems. The students worked individually and had to solve several small tasks. The second exercise was on software correlation. The students worked in small groups of 4-5 persons and used the DiFX software correlator and the Haystack fringe-fitting software to derive VLBI group delay observables for the baseline Wettzell-Onsala of a real experiment. The third exercise then concentrated on the analysis of geodetic VLBI data. The students worked again in small groups of 4-5 people and performed the necessary ambiguity resolution and ionospheric corrections, and the final parameter estimation.

There was plenty of opportunity for the students to ask questions after the lectures, and there were lively discussions in the coffee breaks and lunch breaks. The students had access to all teachers and could ask questions and discuss various topics.

At the end of the last day an evaluation questionnaire was handed out to the students and they were asked to evaluate the VLBI Training School. Copies of the original answers can be provided on request. A summary of the results of the evaluation is presented below.

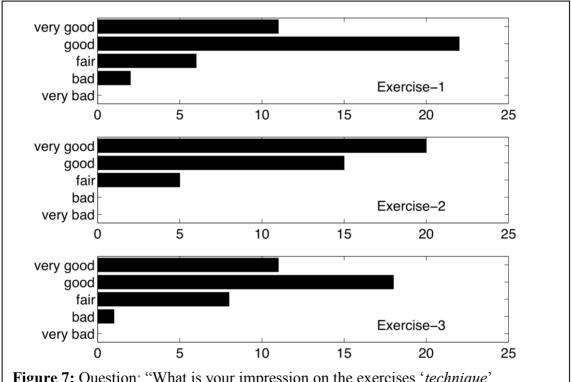


Figure 7: Question: "What is your impression on the exercises 'technique' (Exercise-1), 'correlation' (Exercise-2) and 'analysis' (Exercise-3) that we did during the VLBI school"?

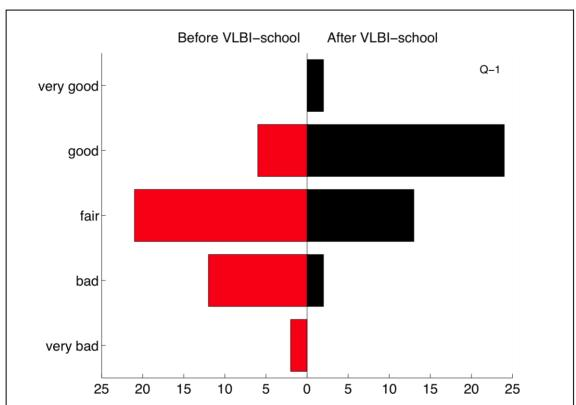


Figure 8: Question: "What was/is your knowledge on 'radio telescopes, feed horns and receivers' before and after the VLBI school"?

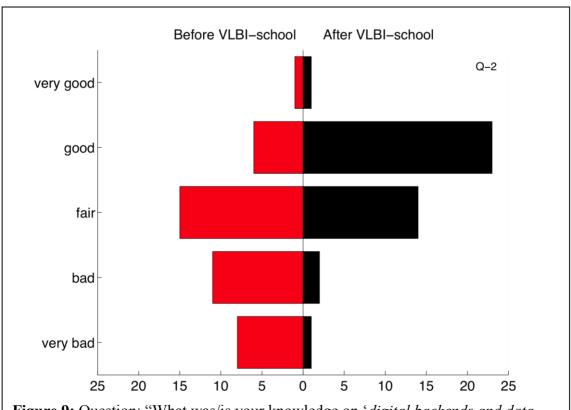


Figure 9: Question: "What was/is your knowledge on 'digital backends and data acquisition' before and after the VLBI school"?

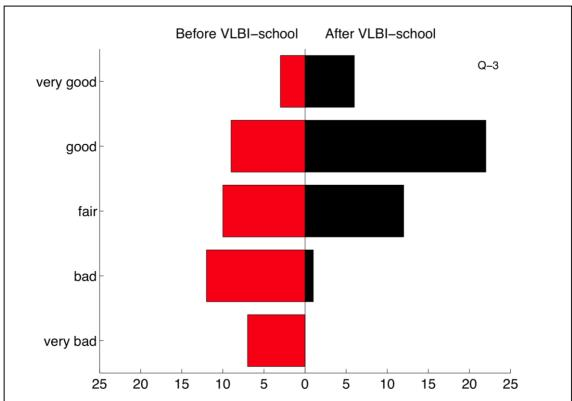


Figure 10: Question: "What was/is your knowledge on 'experiment scheduling' before and after the VLBI school"?

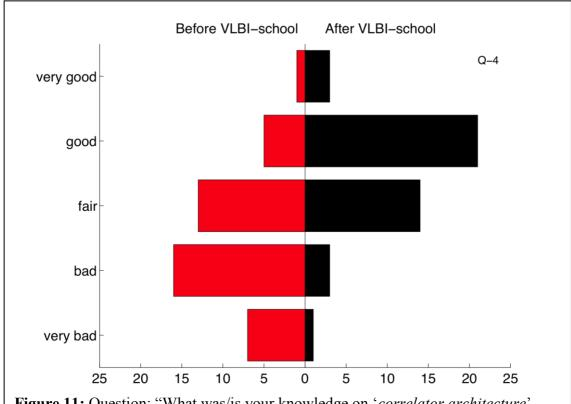


Figure 11: Question: "What was/is your knowledge on 'correlator architecture' before and after the VLBI school"?

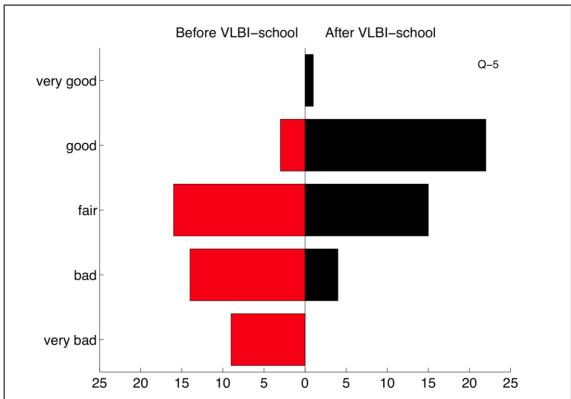


Figure 12: Question: "What was/is your knowledge on 'correlation and post-correlation analysis' before and after the VLBI school"?

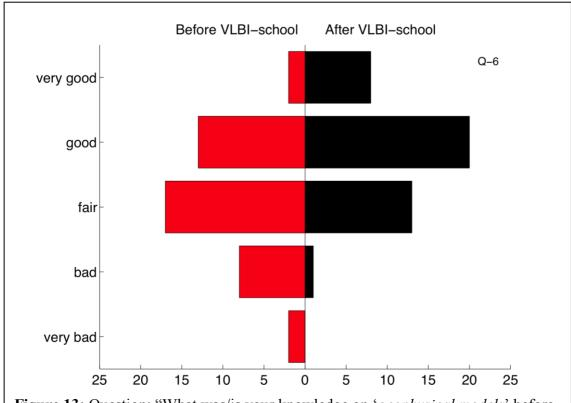


Figure 13: Question: "What was/is your knowledge on 'geophysical models' before and after the VLBI school"?

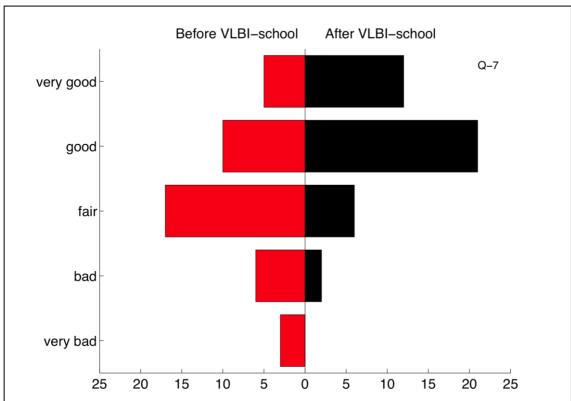


Figure 14: Question: "What was/is your knowledge on '*atmospheric propagation*' before and after the VLBI school"?

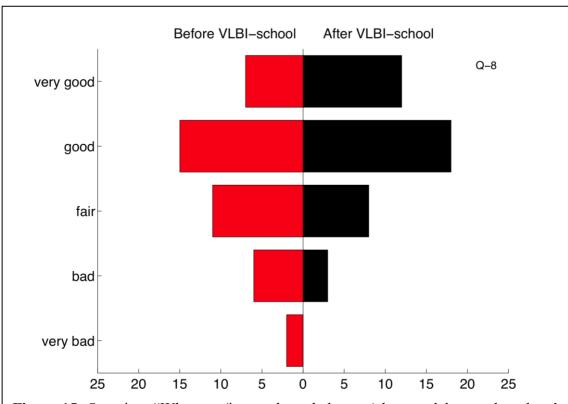


Figure 15: Question: "What was/is your knowledge on 'data modeling and analysis' before and after the VLBI school"?

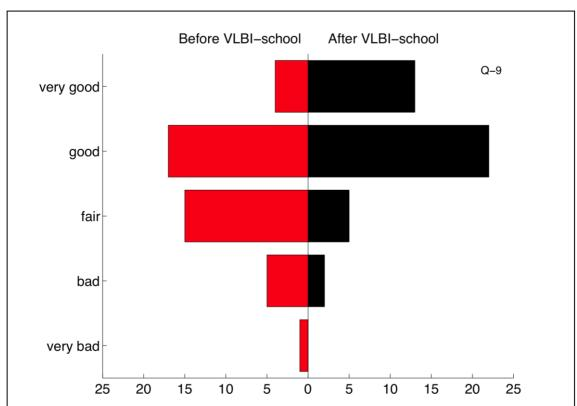


Figure 16: Question: "What was/is your knowledge on '*terrestrial reference frames*' before and after the VLBI school"?

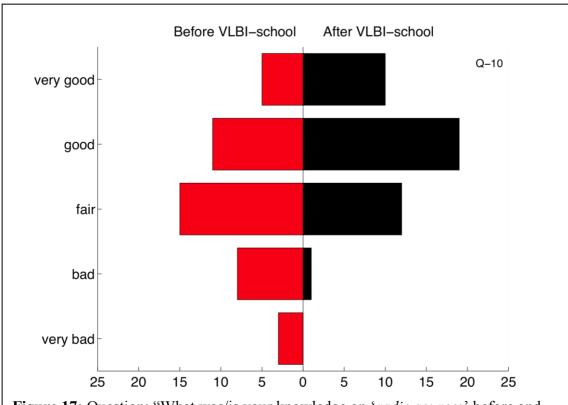


Figure 17: Question: "What was/is your knowledge on 'radio sources' before and after the VLBI school"?

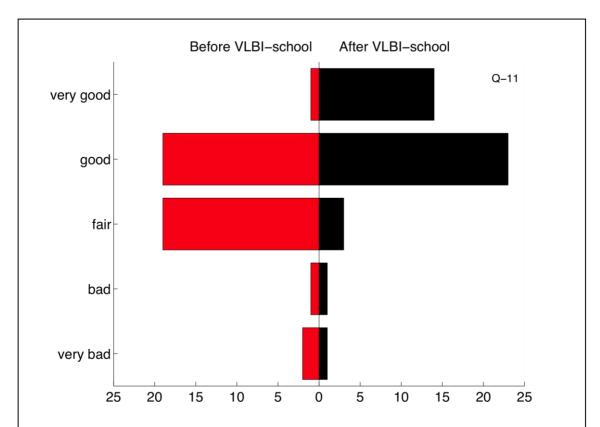


Figure 18: Question: "What was/is your knowledge on 'celestial reference frames' before and after the VLBI school"?

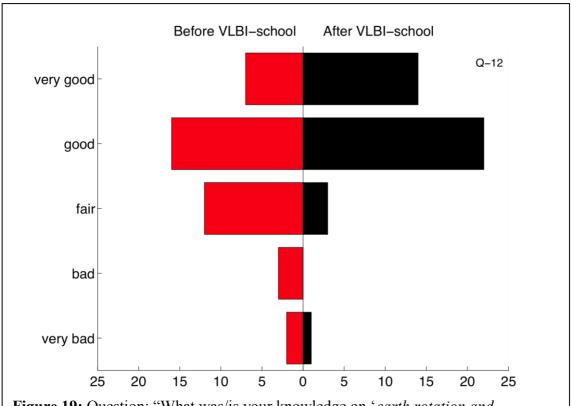


Figure 19: Question: "What was/is your knowledge on 'earth rotation and orientation' before and after the VLBI school"?

The evaluation shows that the three exercises were appreciated by the students and evaluated as 'good' to 'very good'. Several participants answered in the free-text comments of the evaluation questionnaire that the practical exercises were the best part of the VLBI Training School. There was however also some concern that the time was too short to work on some of the exercises. Some participants thought that there should be even more exercises during potential future VLBI Training Schools.

The evaluation also shows that the personal impression of the participants is that they know more on the particular topics after the VLBI Training School than before. More people feel that they have 'good' and 'very good' knowledge after the VLBI Training School. So there appears to be again in knowledge and the goal to provide education and training has been achieved to a large extend. Many of the free-text comments on the lectures said that the lectures gave a very good overview of all features of VLBI.

The lecture slides are available at the webpages of the European VLBI Group for Geodesy and Astrometry (EVGA, www.evga.org/material_vlbi_school_2013.html). The intention is that they can be used as a basis for teaching at educational institutes.

The IVS Directing Board had a directing board meeting in Metsähovi on March 8, after the "EGU and IVS Training School on VLBI for Geodesy and Astrometry". The IVS DB regarded that the "EGU and IVS Training School on VLBI for Geodesy and Astrometry" held in Espoo and Masala was a success. For the next IVS DB in the fall of 2013 a final report of the IVS WG 6 needs to be prepared, so that IVS WG 6 can be closed down. However, then an IVS Committee on Training and Education shall be established, with the task to continue the work started by IVS WG 6. It is anticipated to organize VLBI Training Schools on a regular basis, preferably every third year alternating in connection with the IVS General Meetings and the European VLBI meetings.

D) ATTENDANCE LIST

There were 43 participants in the VLBI Training School coming from 16 different countries. The countries with more than 1 participant were Germany (10), Finland (7), Austria (6), France (3), China (3), Norway (2), Australia (2) and the Netherlands (2). The distribution of the countries is presented in Figure 20. A group photo taken on the second day of the VLBI Training School when lectures and exercise were held at the headquarters of the Finnish Geodetic Institute (FGI) in Masala, is shown in Figure 21.

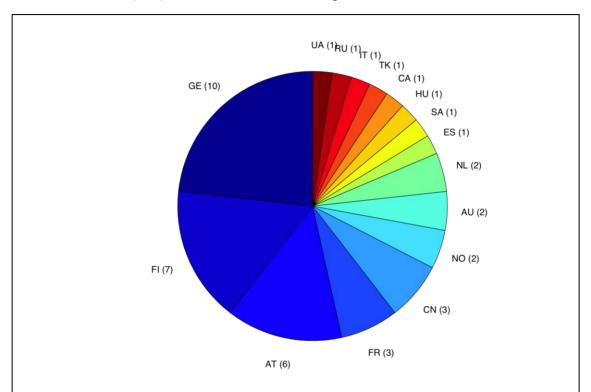


Figure 20: Distribution of participants of the "EGU and IVS Training School on VLBI for Geodesy and Astrometry" per country.



Figure 21: The participants of the "EGU and IVS Training School on VLBI for Geodesy and Astrometry" on Sunday, March 2, 2013, at the Finnish Geodetic Institute, Masala, Finland.

LIST OF PARTICIPANTS:

Bachmann, Sabine
Federal Agency for Cartography and Geodesy
Richard-Strauss-Allee 11
DE-60598 Frankfurt am Main
Germany
(Sabine.Bachmann@bkg.bund.de)

Bocanegra-Bahamón, Tatiana Marcela Joint Institute For VLBI In Europe P.O. Box 2 NL-7990 AA Dwingeloo The Netherlands (bocanegra@jive.nl)

Bouffet, Romuald Laboratoire d'Astrophysique de Bordeaux (LAB) Observatoire Aquitain des Sciences de l'Univers Université Bordeaux 1 - CNRS UMR 5804 2 rue de l'Observatoire BP89 FR-33271 Floirac Cedex France (bouffet@obs.u-bordeaux1.fr)

Collilieux, Xavier IGN/LAREG Université Paris Diderot 35 rue Hélène Brion FR-75013 Paris France (xavier.collilieux@ign.fr)

de Witt, Aletha Hartebeesthoek Radio Astronomy Observatory Farm 502 JQ, Hartebeesthoek Broederstroom Road Krugersdorp District, Gauteng South Africa (alet@hartrao.ac.za)

Esch, Christina Kirschenallee 7 DE-53879 Euskirchen Germany (christina.esch@web.de)

García-Espada, Susana Centro de Desarrollos Tecnológicos Subdirección General de Astronomía, Geodesia y Geofísica D.G.IGN (Ministerio de Fomento) Cerro de la Palera s/n ES-19141 Yebes (Guadalajara)

Spain

(s.gespada@oan.es)

Halsig, Sebastian
Institut für Geodäsie und Geoinformation
Nußallee 17
DE-53115 Bonn
Germany
(halsig@igg.uni-bonn.de)

Iddink, Andreas
Institut fürGeodäsie und Geoinformation
Nußallee 17
DE-53115 Bonn
Germany
(aiddink@uni-bonn.de)

Kallio, Ulla Finnish Geodetic Institute Geodeetinrinne 2 P.O. Box 15 FI-02431 Masala Finland (ulla.kallio@fgi.fi)

Karbon, Maria
Advanced Geodesy Institute of Geodesy and Geophysics (E128)
TU Wien
Gußhausstr. 27-29
AT-1040 Wien
Austria
(mkarbon@mail.zserv.tuwien.ac.at)

Kareinen, Niko
Aalto University
Metsähovi Radio Observatory
Metsähovintie 114
FI-02540 Kylmälä
Finland
(nkareine@kurp.hut.fi)

Kirkvik Ann-Silje Kartverket Kartverksveien 21 NO-3511 Hønefoss Norway

(Ann-Silje.Kirkvik@kartverket.no)

Krásná Hana
Department für Geodäsie und Geoinformation
Technische Universität Wien
Gußhausstraße 27-29
AT-1040 Wien
Austria
(hana.krasna@tuwien.ac.at)

Kunkel, Annemarie Institut für Geodäsie und Geoinformation Nußallee 17 DE-53115 Bonn Germany (s6ankunk@uni-bonn.de)

Madzak, Matthias
Department für Geodäsie und Geoinformation
Technische Universität Wien
Gusshausstraße 27-29
AT-1040 Wien
Austria
(matthias.madzak@tuwien.ac.at)

McCallum Jamie
University of Tasmania
School of Mathematics and Physics
Private Bag 37
Hobart TAS 7001
Australia
(Jamie.McCallum@utas.edu.au)

Meschini, Diego Finnish Geodetic Institute Geodeetinrinne 2 P.O. Box 15 FI-02431 Masala Finland (diego.meschini@fgi.fi)

Mishra, Aum Niranjana Franz-Mehring-Platz 3 Zi. Nr. 27.30.16.82 DE-10243 Berlin Germany (niranjana.mishra@yahoo.com)

Molera-Calvés, Guifré Joint Institute for VLBI in Europe Oude Hoogeveensedijk 4 NL-7991 Dwingeloo The Netherlands (molera@jive.nl)

Mora-Diaz, Julian Andres
Technische Universität München
Fachgebiet Satellitengeodäsie
Arcisstraße 21
DE-80333 München
Germany
(Mora@dgfi.badw.de)

Orosz, Gábor Department of Geodesy and Surveying Budapest University of Technology and Economics Müegyetem rkp. 3 HU–1111 Budapest Hungary (gabor.orosz@gmail.com)

Plank, Lucia
Technische Universität Wien
Department für Geodäsie und Geoinformation
Forschungsgruppe Höhere Geodäsie, E120/4
Gußhausstraße 27-29,
AT-1040 Wien
Austria
(lucia.plank@tuwien.ac.at)

Ramakrishnan, Venkatessh Aalto University Metsähovi Radio Observatory Metsähovintie 114 FI-02540 Kylmälä Finland (venkatessh.ramakrishnan@aalto.fi)

Raposo-Pulido, Virginia
Helmholtz-Zentrum Potsdam
DeutschesGeoForschungsZentrum GFZ
Telegrafenberg, A17
DE-14473 Potsdam
Germany
(raposo@gfz-potsdam.de)

Rastorgueva-Foi, Elizaveta Aalto University, Metsähovi Radio Observatory Metsähovintie 114 FI-02540 Kylmälä

Finland

(elizaveta.rastorgueva@aalto.fi)

Schönberger, Caroline Josef-Gall-Gasse 3/5 AT-1020 Wien Austria (casch@gmx.at)

Searle, Anthony
Natural Resources Canada
Geodetic Survey Division
615 Booth Street
Ottawa, Ontario
K1A 0E9
Canada
(Anthony.Searle@NRCan-RNCan.gc.ca)

Shabala, Stanislav University of Tasmania School of Mathematics and Physics Private Bag 37 Hobart TAS 7001 Australia (Stanislav.Shabala@utas.edu.au)

Shang, Luyao VLBI Laboratory Shanghai Astronomical Observatory Chinese Academy of Sciences 80 Nandan Road Xuhui District Shanghai City China (shly@shao.ac.cn)

Siebert, Moritz Ny-Ålesund Geodetic Observatory NO-9173 Ny-Ålesund Norway (moritz.sieber@kartverket.no)

Soja, Benedikt
Forschungsgruppe Höhere Geodäsie / E-120-4
Department für Geodäsie und Geoinformation
Technische Universität Wien
AT-1040 Wien
Austria
(b.soja@gmx.at)

Stetter, Monika
Forschungseinrichtung Satellitengeodäsie (FESG)
Technische Universität München (TUM)
DE-80290 München
Germany
(m.stetter@tum.de)

Teke, Kamil
Hacettepe University
Department of Geomatics Engineering
Beytepe
TR-06800 Ankara
Turkey
(kteke@hacettepe.edu.tr)

Tornatore, Vincenza
DIIAR Politecnico di Milano
(Sezione rilevamento)
Piazza Leonardo da Vinci 32
IT-20133 Milano
Italy
(vincenza.tornatore@polimi.it)

Trofimov, Dmitrii Astronomical Institute St. Petersburg State University Universitetskaya nab 7-9 St. Petersburg Russia (dm.trofimov@gmail.com)

Tkachuk, Vadym
Taras Shevchenko National University of Kyiv
Glushkova ave. 4
UA-03127 Kyiv
Ukraina
(vadimol92@gmail.com)

Ullrich, Dieter Bundesamt für Kartographie und Geodäsie VLBI-Gruppe Karl-Rothe-Straße 10-14 DE-04105 Leipzig Germany (dieter.ullrich@bkg.bund.de)

Uunila, Minttu Aalto University, Metsähovi Radio Observatory Metsähovintie 114 FI-02540 Kylmälä Finland

(minttu.uunila@aalto.fi)

Verma, Ashok Kumar Observatoire de Besançon BP 1615 FR-25010 Besançon France (ashok@obs-besancon.fr)

Zhang, Jinwei Shanghai Astronomical Observatory Chinese Academy of Sciences 80 Nandan Road CN-200030 Shanghai China (jwzhang@shao.ac.cn)

Zubko, Nataliya Finnish Geodetic Institute Geodeetinrinne 2 P.O. Box 15 FI-02431 Masala Finland (nataliya.zubko@fgi.fi)

Xu, Minghui Shanghai Astronomical Observatory Chinese Academy of Sciences 80 Nandan Road CN-200030 Shanghai China (mhxu@shao.ac.cn)